

# Water Sharing Plan for the Coopers Creek Water Source 2003

[2003-140]



# **Status Information**

# **Currency of version**

Historical version for 1 July 2004 to 9 December 2004 (accessed 23 November 2024 at 13:54)

Legislation on this site is usually updated within 3 working days after a change to the legislation.

# **Provisions in force**

The provisions displayed in this version of the legislation have all commenced.

# Notes-

# • See also Statute Law (Miscellaneous Provisions) Bill (No 2) 2004

• Note

In incorporating the amendments made by the *Water Management (Minister's Plans) Order No 2 of 2004*, published in Gazette No 110 of 1.7.2004, p 5072, changes have been made to the numbering of some of the provisions to maintain appropriate numerical or alphabetical order.

# Authorisation

This version of the legislation is compiled and maintained in a database of legislation by the Parliamentary Counsel's Office and published on the NSW legislation website, and is certified as the form of that legislation that is correct under section 45C of the Interpretation Act 1987.

File last modified 19 November 2004

# Water Sharing Plan for the Coopers Creek Water Source 2003



# Contents

Part 1 Introduction 7
1 Name of Plan7
2 Nature and status of this Plan7
3 Date of commencement
4 Area to which this Plan applies
5 Waters to which this Plan applies7
6 Interpretation
7 Effect on licences, authorities and permits under the Water Act 19128
8 State Water Management Outcomes Plan8
Part 2 Vision, objectives, strategies and performance indicators
9 Vision, objectives, strategies and performance indicators8
10 Vision
11 Objectives
12 Strategies
13 Performance indicators
Part 3 Basis for water sharing
14 Basis for water sharing
15 Climatic variability
16 Extraction management unit
17 Flow classes
18 Flow reference point

19 Determination of flow class
Part 4 Environmental water provisions
20 Environmental water provisions
21 Planned environmental water
22 Extraction by water supply work
23 Planned environmental water
24 Adaptive environmental water
Part 5 Basic landholder rights
25 Basic landholder rights
26 Domestic and stock rights
27 Native title rights
28 Harvestable rights
Part 6 Bulk access regime 15
29 Bulk access regime15
Part 7 Requirements for water under access licences
30 Requirements for water under access licences16
31 Estimate of water requirements
Part 8 Rules for granting access licences
32 Rules for granting access licences
33 Aboriginal assessment of new access licences
Part 9 Limits to the availability of water
Division 1 Long-term average extraction limit
34 Limits to the availability of water
35 Extraction management unit
36 Long-term average extraction limit
37 Variation of the long-term average extraction limit
Division 2 Available water determinations
38 Available water determinations

Part 10 Rules for managing access licences
Division 1 General
39 Rules for managing access licences
Division 2 Water allocation account management
40 Water allocation account management
41 Water allocation accounts
42 Accrual of water allocations
43 Annual accounting for water extraction22
44 Three year accounting for water extraction
Division 3 Sharing flows on a daily basis
45 Sharing flows on a daily basis
46 Total daily extraction limits
47 Initial assignment of the TDEL to categories of access licence
48 Unassigned TDEL
49 Daily extraction limits for individual access licence holders
50 Granting of unassigned TDEL
51 Adjustment to TDELs and IDELs
52 Administrative arrangements for managing access to daily flows
53 Infrastructure failure
Part 11 Access licence dealing rules
54 Access licence dealing rules
55 Rules relating to constraints within this water source
56 Rules for access licence dealings which alter the times, rates or circumstances specified in access licence extraction components
57 Rules for change of water source
58 Rules for conversion of access licence category
59 Rules for interstate access licence transfer
60 Rules for water allocation assignments between water sources
61 Rules for interstate assignment of water allocations

Part 12 Mandatory conditions
62 Mandatory conditions on access licences
63 Very low flow access conditions
64 Unregulated river access licences
65 Local water utility access licences
66 Domestic and stock access licences
67 Runoff harvesting access licences
68 Unregulated river (Aboriginal commercial) access licences
69 Unregulated river (Aboriginal cultural) access licences
70 Unregulated river (research) access licences
71 Mandatory conditions on water supply works approvals
Part 13 Granting and amending water supply works approvals
72 Granting and amending water supply works approvals
73 Runoff harvesting dams
74 In-river dams
Part 14 Monitoring and reporting
75 Monitoring and reporting of performance indicators
Part 15 Amendment of this Plan
76 Amendment of this Plan
77 Assessment of fish passage requirements
78 Review of fish passage assessment
79 Other amendment of this Plan
Dictionary
Schedule 2 Coopers Creek Water Source 40
Schedule 3 Rivers in the Coopers Creek Water Source
Schedule 4 Access licences with very low flow access
Schedule 5 Contribution to relevant targets in the December 2002 State Water Management Outcomes Plan

	. 41
Schedule 6 Richmond River Extraction Management Unit	45
Appendix 1 Northern Rivers Water Management Area	46
Appendix 2 Location of maps	46
Appendix 3 Performance indicators	47
Appendix 4 (Repealed)	50

# Water Sharing Plan for the Coopers Creek Water Source 2003



# Part 1 Introduction

# 1 Name of Plan

This Plan is the *Water Sharing Plan for the Coopers Creek Water Source 2003* (hereafter *this Plan*).

# 2 Nature and status of this Plan

- This Plan is made under section 50 of the *Water Management Act 2000* as amended (hereafter *the Act*).
- (2) This Plan covers the core provisions of section 20 of the Act for water sharing, and additional provisions of section 21 of the Act, and other relevant matters.

# 3 Date of commencement

This Plan takes effect on 1 July 2004 and ceases 10 years after that date.

# 4 Area to which this Plan applies

 The area in respect of which this Plan is made is that area of land within the Northern Rivers Water Management Area known as the Coopers Creek Water Source (hereafter *this water source*) as shown on the map in Schedule 2.

# Note—

The Northern Rivers Water Management Area is as shown on the map in Appendix 1.

# Note-

Maps referred to in this Plan may be inspected at offices of the Department of Land and Water Conservation listed in Appendix 2.

# 5 Waters to which this Plan applies

(1) The waters of this water source include all water occurring on the land surface shown on the map in Schedule 2 including, but not limited to:

- (a) all rivers in this water source including those nominated in Schedule 3, and
- (b) all lakes and wetlands in this water source.
- (2) The waters of this water source exclude all water contained within aquifers underlying this water source.

# 6 Interpretation

- (1) Terms that are defined in the Act have the same meaning in this Plan and the effect of these terms may be explained in Notes.
- (2) Additional terms to those identified in subclause (1) are defined in Schedule 1.
- (3) Notes in the text of this Plan do not form part of this Plan.
- (4) Schedules to this Plan form part of this Plan.
- (5) Appendices to this Plan do not form part of this Plan.

# 7 Effect on licences, authorities and permits under the Water Act 1912

- (1) This Plan applies from commencement to those matters that are administered under the Act at that time.
- (2) This Plan applies to other matters from the date the relevant provisions of the Act are commenced.

#### Note-

To the extent possible, the rules embodied in this Plan will apply to matters administered under the *Water Act 1912* in the interim.

# 8 State Water Management Outcomes Plan

- In accordance with section 16 (1) (a) of the Act, this Plan is consistent with the State Water Management Outcomes Plan published in the NSW Government Gazette on 20 December 2002 (hereafter *the SWMOP*).
- (2) Schedule 5 identifies the SWMOP targets applicable to this Plan and how this Plan contributes to those targets.

# Part 2 Vision, objectives, strategies and performance indicators

# 9 Vision, objectives, strategies and performance indicators

This Part is made in accordance with section 35 (1) of the Act.

# 10 Vision

The vision for this Plan is for the environment of the Coopers Creek Water Source to

receive the necessary water to sustain healthy functioning ecosystems and provide flows to downstream sub-catchments, and that an informed, water efficient community is provided with water to meet its needs.

# **11** Objectives

The objectives of this Plan are to:

- (a) provide opportunities for access to water in this water source for domestic and stock purposes while encouraging and supporting efficient, innovative water use, alternative water sources and drought management strategies,
- (b) ensure Aboriginal cultural needs are considered in flow management decisions for this water source, to enable maintenance and protection of values and places of importance under traditional laws, customs and practices,
- (c) protect the variability of natural flow conditions thereby maintaining and improving the overall health of this water source and related ecosystems, including threatened species,
- (d) preserve and maintain the functions of natural low flows in Coopers Creek and its tributaries, particularly during dry periods,
- (e) provide opportunities for access to water for irrigation and other commercial purposes in this water source,
- (f) enhance the health of the Wilsons River and the Richmond estuary by ensuring adequate downstream flow contributions from this water source, and
- (g) protect and improve water quality in this water source through the management of flows.

# Note—

This objective refers to maintaining water quality. Although there are no specific strategies directly related to this objective in this Plan, the environmental water provisions in this Plan make a positive contribution to maintaining water quality.

# 12 Strategies

The strategies of this Plan are to:

- (a) establish cease (and commence) to pump levels and flow classes,
- (b) limit the amount of water that can be extracted on a daily basis from different flow classes,
- (c) limit the long-term average extraction of water,
- (d) clearly define access rules and conditions for extracting water from this water source,

- (e) establish rules for determining the water available from time to time under access licences,
- (f) establish water allocation accounting rules, and
- (g) specify access licence dealing rules that maximise flexibility for water users without adversely impacting on this water source.

# **13** Performance indicators

The following indicators are to be used to determine the performance of this Plan against its objectives:

- (a) change in low flows,
- (b) change in moderate to high flows,
- (c) change in ecological condition of this water source and dependent ecosystems,
- (d) extent to which basic landholder rights requirements have been met,
- (e) change in economic benefits derived from water extraction and use,
- (f) extent to which native title rights requirements have been met,
- (g) extent of recognition of spiritual, social and customary values of water to Aboriginal people, and
- (h) (Repealed)

# Note-

Appendix 3 details the objectives to which these performance indicators relate and the methods for assessing these indicators.

# Part 3 Basis for water sharing

# 14 Basis for water sharing

This Part is made in order to give effect to section 5 (3) of the Act, and in accordance with sections 20 (2) (c) and 21 (e) of the Act.

# 15 Climatic variability

- (1) This Plan recognises climatic variability and therefore river flow variability in this water source.
- (2) To give effect to subclause (1), this Plan has provisions that manage:
  - (a) the sharing of water in this water source within the limits of water availability on a long-term average basis, and

(b) sharing of the flows that occur in this water source on a daily basis.

# 16 Extraction management unit

- (1) The availability of water for extraction from this water source on a long-term average basis will be determined at the level of an extraction management unit.
- (2) The extraction management unit of which this water source is part is known as the Richmond River Extraction Management Unit, and is shown on the map in Schedule 6.

# 17 Flow classes

This Plan establishes the following flow classes as the basis for sharing of daily flows:

- (a) very low flow class:
  - (i) flows at or less than 14 megalitres per day (hereafter *ML/day*) for all months, excluding July, August and September, in years 1 to 5 of this Plan,

#### Note-

14 ML/day corresponds to the estimated 97<sup>th</sup> percentile of flows in the critical month of December, and is referred to as the cease to pump on a falling river and the commence to pump on a rising river.

(ii) flows at or less than 20 ML/day during July, August and September in years 1 to 5 of this Plan,

#### Note-

20 ML/day corresponds to the estimated 93<sup>rd</sup> percentile of flows in the critical month of December, and is referred to as the cease to pump on a falling river and the commence to pump on a rising river.

(iii) flows at or less than 17 ML/day for all months excluding July, August and September, in years 6 to 10 of this Plan, and

#### Note-

17 ML/day corresponds to the estimated 95<sup>th</sup> percentile of flows in the critical month of December, and is referred to as the cease to pump on a falling river and the commence to pump on a rising river.

(iv) flows at or less than 31 ML/day during during July, August and September in years 6 to 10 of this Plan,

#### Note-

31 ML/day corresponds to the estimated 95<sup>th</sup> percentile of all days of flow, and is referred to as the cease to pump on a falling river and the commence to pump on a rising river.

# (b) A class:

(i) flows greater than 14 ML/day and at or less than 36 ML/day for all months excluding July, August and September, in years 1 to 5 of this Plan,

- (ii) flows greater than 20 ML/day and at or less than 36 ML/day during July, August and September, in years 1 to 5 of this Plan,
- (iii) flows greater than 17 ML/day and at or less than 36 ML/day for all months excluding July, August and September, in years 6 to 10 of this Plan, and
- (iv) flows greater than 31 ML/day and at or less than 36 ML/day during July, August and September in years 6 to 10 of this Plan,
- (c) B class flows greater than 36 ML/day and at or less than 115 ML/day, and
- (d) C class flows greater than 115 ML/day.

# Note-

The flow classes have been determined based on flow information that inherently includes seasonal effects as well as evaporation and seepage losses.

# **18** Flow reference point

For the purpose of this Plan, all flows referred to relate to the estimated flows at the flow reference point at the downstream end of this water source, as shown on the map in Schedule 2.

# **19** Determination of flow class

Announcement of daily flow classes will be made from time to time by the Minister based on the flow at a flow gauging station, correlated to the flow reference point established in clause 18.

# Part 4 Environmental water provisions

# 20 Environmental water provisions

This Part is made in accordance with sections 5 (3) and 8 (1), 8 (2) and 20 (1) (a) of the Act.

# 21 Planned environmental water

- (1) Environmental health water is identified and established as follows:
  - (a) In very low flows, the flow occurring in this water source minus 0.05 ML/day, minus the very low flow access permitted under clause 63 of this Plan.

Note-

0.05 ML/day is the amount of water estimated at the commencement of this Plan for basic landholder rights.

(b) In A class flows, the flow occurring in this water source minus 18.12 ML/day. **Note**—

18.12 ML/day is the amount of water estimated at the commencement of this Plan for A class total daily extraction limit and basic landholder rights.

(c) In B class flows, the flow occurring in this water source minus 58.12 ML/day. **Note**—

58.12 ML/day is the amount of water estimated at the commencement of this Plan for B class total daily extraction limit and basic landholder rights.

(d) In C class flows, the flow occurring in this water source minus 60.12 ML/day. **Note**—

60.12 ML/day is the amount of water estimated at the commencement of this Plan for C class total daily extraction limit and basic landholder rights.

- (2) Environmental health water is maintained as follows:
  - (a) In very low flows:
    - (i) the holders of access licences, excluding access licences listed in Schedule 4, are not permitted any access,
    - (ii) access licence holders listed on Schedule 4 may have limited access to very low flows in accordance with clause 63,
    - (iii) persons exercising native title and domestic and stock basic rights may take a combined total of up to 0.05 ML/day.

#### Note-

The Minister may issue an Order under section 323 or 328 of the Act to restrict the exercise of domestic and stock rights from this water source to protect the environment for reasons of public health, or to preserve basic landholder rights.

- (b) In each of A class, B class and C class flows:
  - (i) the holders of access licences have restricted access to water as specified in clause 46,
  - (ii) persons exercising domestic and stock and native title rights may take water, and
  - (iii) if the water taken under domestic and stock and native title rights is assessed to be exceeding 0.05 ML/day in this flow class the access to water for access licences will be reduced in accordance with clause 51 to maintain the environmental water in this flow class.
- (c) In all flow classes, limits are imposed on the availability of water in accordance with clauses 36 and 38, that protect a proportion of natural river flows for fundamental ecological needs from increases in long-term water extraction.

#### Note-

These rules protect the water for the environment by limiting both the water extracted over the long term, and the rate of extraction of water in different flow ranges, thereby achieving the objectives of this Plan.

#### Note-

This Plan recognises that the planned environmental water provisions provide non-extractive benefits, including traditional Aboriginal spiritual, social and cultural benefits, and a contribution to improved water quality.

# 22 Extraction by water supply work

Notwithstanding all other rights and conditions, extraction of water from a river by an approved water supply work is permitted only if there is visible flow in the river in the vicinity of the work.

# 23 Planned environmental water

At the commencement of this Plan, there is no water committed for specified environmental purposes in accordance with section 8 (1) (b) of the Act.

# 24 Adaptive environmental water

- (1) At any time an access licence holder may, by a process determined by the Minister, commit all or part of their licence as adaptive environmental water.
- (2) The conditions of the commitment specified in subclause (1):
  - (a) are to be established by the Minister,
  - (b) are to be specified on the licence, and
  - (c) shall be such as to ensure that there is a contribution to the objectives of this Plan.
- (3) At the commencement of this Plan there are no access licences committed to an environmental purpose in accordance with section 8 (1) (c) of the Act.

# Part 5 Basic landholder rights

# 25 Basic landholder rights

This Part is made in accordance with sections 5 (3) and 20 (1) (b) of the Act.

# 26 Domestic and stock rights

- (1) At the commencement of this Plan the water requirements of holders of domestic and stock rights are estimated to be a total of 0.05 ML/day.
- (2) This Plan recognises that the exercise of domestic and stock rights may increase during the term of this Plan.

Note-

Increase in use of domestic and stock rights may occur as a result of an increase in the number of landholdings fronting rivers and lakes in this water source or as a result of an increase of the exercise of basic landholder rights by existing landholders.

# 27 Native title rights

- (1) At the commencement of this Plan there are no holders of native title rights and therefore the water requirements for native title rights are a total of 0 ML/day.
- (2) This Plan recognises that the exercise of native title rights may increase during the term of this Plan.

# Note—

Increase in use of native title rights may occur as a result of the granting of native title rights under the Commonwealth's *Native Title Act 1993*.

# 28 Harvestable rights

The requirement for water under harvestable rights is the amount of water owners of land are entitled to capture pursuant to the harvestable rights Order published in the NSW Government Gazette on 23 March 2001 under section 54 of the Act.

# Part 6 Bulk access regime

# 29 Bulk access regime

- (1) This Part is made in accordance with section 20 (1) (e) of the Act.
- (2) This Plan establishes a bulk access regime for the extraction of water under access licences in this water source having regard to:
  - (a) the environmental water provisions established under Part 4 of this Plan,
  - (b) the requirements for basic landholder rights identified under Part 5 of this Plan, and
  - (c) the requirements for water for extraction under access licences identified under Part 7 of this Plan.
- (3) The bulk access regime established in subclause (2):
  - (a) recognises the effect of climatic variability on the availability of water as provided for under Part 3 of this Plan,
  - (b) establishes rules according to which access licences are granted as provided for in Part 8 of this Plan,
  - (c) recognises and is consistent with limits to the availability of water as provided for in Part 9, Division 1 of this Plan,
  - (d) establishes rules according to which available water determinations are to be

made as provided for in Part 9 Division 2 of this Plan,

- (e) establishes rules according to which access licences are managed as provided for in Part 10 of this Plan, and
- (f) establishes rules with respect to the priorities according to which access licences are to be adjusted as a consequence of any reduction in the availability of water as provided for in Parts 9 and 10 of this Plan.

# Part 7 Requirements for water under access licences

# 30 Requirements for water under access licences

This Part is made in accordance with section 20 (1) (c) of the Act. Note—

The amount of water specified in this Part represents the total volumes specified on access licences in this water source. It is not a commitment to supply that water.

# **31** Estimate of water requirements

- It is estimated that at the time of commencement of Part 2 of Chapter 3 of the Act in the area in respect of which this Plan is made, the requirements identified for water for extraction under access licences within this water source will total approximately 5,887 megalitres per year (hereafter *ML/yr*).
- (2) It is estimated that at the time of commencement of Part 2 of Chapter 3 of the Act in the area in respect of which this Plan is made, there will be several runoff harvesting access licences in this water source, that will have their access licence share component expressed as the water that can be extracted from time to time from the approved works.
- (3) This Plan recognises that the total requirements for water for extraction within this water source may change during the term of this Plan as a result of:
  - (a) the granting, surrender, cancellation or non-renewal of access licences,
  - (b) variations to local water utility licences arising from sections 66 (3) or 66 (4) of the Act, or
  - (c) the granting of an application to an existing access licence holder under the provisions of clause 32 (3) (c), up to a maximum total additional share components in this water source of 3,000 ML/year.

# Part 8 Rules for granting access licences

# 32 Rules for granting access licences

(1) This Part is made in accordance with sections 20 (2) (b) and 63 of the Act, having

regard to the limits to water availability in this water source and the need to protect the ecological health of the river.

- (2) Access licences may be granted in this water source subject to any embargo on the making of applications for access licences made under Chapter 3 Part 2 Division 7 of the Act.
- (3) The Minister should declare an embargo on the making of applications for access licences in this water source, other than access licences of the following kinds:
  - (a) local water utility access licences,

Note—

Pursuant to sections 66 (3) and 66 (4) of the Act, the Minister may also vary a local water utility's share component at 5 year intervals, or on application of the local water utility where there is a rapid growth in population.

- (b) domestic and stock access licences,
- (c) unregulated river access licence share components for existing access licence holders, providing individual daily extraction limits (hereafter *IDEL*) are surrendered as follows:
  - (i) the access licence share component may increase by 100% if all A class IDELs are surrendered,
  - (ii) the access licence share component may increase by 200% if all A and B class IDELs are surrendered,
  - (iii) IDEL in C class will not change,
  - (iv) to be eligible for additional share component under subclause (3) (c), the IDEL surrendered must be the full IDEL initially assigned to the access licence, as amended by clause 51,
  - (v) the share component that is increased in accordance with subclauses (3) (c) (i) or (ii) cannot exceed the initial share component of the access licence to which the IDEL was originally assigned,
  - (vi) the total daily extraction limit in clauses 46 and 47 will be reduced by the amount of IDEL surrendered in A and B class, and
  - (vii) the granting of these additional share component may continue as long as the additional share component for this water source resulting from subclause(3) (c) does not exceed 3,000 ML/yr,
- (d) a specific purpose access licences for which application are provided for under the regulations in accordance with section 61 (1) (a) of the Act,

- (e) unregulated river (Aboriginal commercial) access licences, where the share component does not exceed 10 ML/yr per application,
- (f) unregulated river (Aboriginal cultural) access licences up to 10 ML/yr per application, or
- (g) unregulated river (research) access licences where the share components does not exceed 10 ML/yr per application.
- (4) In applying for a new access licence, the applicant must establish the purpose and circumstance relating to that access licence, and that the share and extraction components sought will be the minimum required to meet that purpose and circumstance.
- (5) Subclause (4) does not apply to an application for a new access licence arising from:
  - (a) section 61 (1) (c), of the Act, where the right has been acquired by auction, tender or other open market process, or
  - (b) an access licence dealing.
- (6) Any IDEL granted in accordance with this clause will not exceed the IDEL initially assigned to an equivalent share component for that category of access licence, as varied by clause 51.
- (7) (Repealed)
- (8) Runoff harvesting access licences may have the share component expressed either as a volume in ML/yr or in terms of the amount of water that can be extracted from time to time from specified works.

# 33 Aboriginal assessment of new access licences

- The Minister should seek the views of the Bundjalung Aboriginal Elders Council and the Ngulingah Aboriginal Land Council in relation to all dealings under sections 71D, 71F, 71J and 71G of the Act, and new access licence applications.
- (2) The Minister will consider any advice provided under subclause (1) before making a determination on an access licence application or dealing referred to in subclause (1).
- (3) In the event of an application for an Aboriginal commercial access licence, the Minister will seek the views of the Aboriginal Reference Group as to the benefit derived from the proposed application. Where an Aboriginal Reference Group has yet to be established, the advice of the Bundjalung Aboriginal Elders Council and the Ngulingah Aboriginal Land Council will be sought.

# Part 9 Limits to the availability of water

# **Division 1 Long-term average extraction limit**

# 34 Limits to the availability of water

This Division is made in accordance with section 20 (2) (a) of the Act.

# 35 Extraction management unit

Management of the long-term extraction of water in this water source will be undertaken in the context of the Richmond River Extraction Management Unit (hereafter **this Unit**) referred to in clause 16 (2).

# 36 Long-term average extraction limit

The long-term average extraction limit for this Unit of which this water source is a part will be the total of:

- (a) the quantity of water specified in conditions attached to or included in entitlements issued under Part 2 of the Water Act 1912 in this Unit, immediately prior to the commencement of Part 2 of Chapter 3 of the Act for this Unit,
- (b) an estimate of annual extraction of water (excluding those exercised via a water bore) under domestic and stock and native title rights in this Unit at the commencement of this Plan, and
- (c) any access licence share component granted in accordance with clause 32 (3) (c).

# 37 Variation of the long-term average extraction limit

The long-term average extraction limit of this Unit may be varied by the Minister if dealings under Part 11 of this Plan result in the issuing or cancellation of access licences in this Unit.

# **Division 2 Available water determinations**

# 38 Available water determinations

- (1) This Division is made in accordance with section 20 (2) (b) of the Act.
- (2) In making an available water determination under section 59 of the Act, the Minister should consider the following rules:
  - (a) water extraction in this Unit will be monitored in each water accounting year to determine if there is any growth in volumes extracted above the extraction limit specified in clause 36, based on comparison of the extraction limit against the average extraction within this Unit over that year and the preceding 2 years,
     Note—

A water accounting year is defined in clause 43 (3).

- (b) if water that, pursuant to an access licence, is committed as adaptive environmental water to be left in a river for environmental purposes, then for the purpose of subclause (a), the extraction will be assumed to be 100% of the available water determination,
- (c) if water that, pursuant to an access licence, is committed as adaptive environmental water to be extracted for environmental purposes, then for the purpose of subclause (a), the extraction will be that measured through the approved water supply work,
- (d) for all access licences, an initial available water determination, of such volume of water as is equivalent to two times the access licence share component, should be made on 1 July 2003, and such determination should apply for one water accounting year,
- (e) from 1 July 2004, available water determinations for local water utility and domestic and stock access licences should be of such volume of water as is equivalent to the access licence share component, with priority given to making this water available above the making of water available to all other categories of access licence, and such determinations should be made annually,
- (f) from 1 July 2004, available water determinations for unregulated river access licences, including all subcategories, should be such volume of water as is equivalent to the access licence share component, except as provided in subclauses (g) and (h), and such determinations should be made annually,
- (g) if the 3 year average of extraction in this Unit exceeds the long-term average extraction limit established in clause 36 by 5% or greater, then the available water determination for the following water accounting year for unregulated river access licences in this water source should be reduced by an amount that is assessed necessary by the Minister to return subsequent total water extraction to the longterm average extraction limit,
- (h) if the 3 year average of extraction in this Unit is less than 95% of the long-term average extraction limit established in clause 36, the available water determination for unregulated river access licences in this water source shall be increased to such an extent as to allow extraction to increase to that extraction limit,
- (i) notwithstanding subclause (h), and excepting the initial available water determination made in accordance with subclause (d), the available water determination should not exceed 100% of the total access licence share components,

- (j) a new available water determination for unregulated river access licences determined under subclause (g) or (h) should be repeated for each of the subsequent two water accounting years unchanged in quantity, and
- (k) available water determinations for runoff harvesting access licences should be made annually and should be either the access licence share component or the water that can be extracted from time to time from the approved works, depending on the manner in which the share component is expressed on the licence.

# Part 10 Rules for managing access licences

# **Division 1 General**

# **39** Rules for managing access licences

This Part is made in accordance with sections 20 (2) (b), 21 (a) and 21 (c) of the Act, having regard to:

- (a) the environmental water rules established in Part 4 of this Plan,
- (b) requirements for water to satisfy basic landholder rights identified in Part 5 of this Plan, and
- (c) requirements for water for extraction under access licences in Part 7 of this Plan.

# **Division 2 Water allocation account management**

# 40 Water allocation account management

This Division is made in accordance with sections 20 (2) (b) and 21 (c) of the Act.

# 41 Water allocation accounts

In accordance with section 85 of the Act, a water allocation account shall be established for each access licence in this water source.

# Note—

Water allocations may be assigned to, or from, these accounts by a water allocation assignment made under section 71T of the Act, where these are allowed under rules specified in Part 11 of this Plan.

#### Note-

Water allocations may also be recredited to these accounts in accordance with section 76 of the Act, subject to the operation of a return flows scheme established under section 75 of the Act.

# 42 Accrual of water allocations

Water allocations will be accrued into water allocation accounts in accordance with the Minister's available water determinations as specified in clause 38.

# 43 Annual accounting for water extraction

- (1) Water taken from this water source will be accounted for at least annually.
- (2) Water extracted by a water supply work nominated by an access licence is taken to be extracted and will be periodically debited against the access licence water allocation account.
- (3) A water accounting year shall be the 12 month period commencing 1 July.
- (4) The maximum water allocation that can be carried over from one water accounting year to the next is 100% of the access licence share component.
- (5) In any one water accounting year, water taken from this water source under an access licence may not exceed the volume in the water allocation account, subject to clause 43 (1).
- (6) A water allocation account shall remain at or above zero at all times.

# 44 Three year accounting for water extraction

- (1) Water taken from this water source in any 3 consecutive water accounting years under an access licence may not exceed a volume consisting of:
  - (a) the water allocations accrued under the licence in those years,
  - (b) plus any water allocations assigned from another licence by a water allocation assignment under section 71T of the Act in those years,
  - (c) plus any water allocations recredited in accordance with section 76 of the Act in those years, and
  - (d) minus any water allocations assigned to another licence, by a water allocation assignment under section 71T of the Act in those years.
- (2) Notwithstanding subclause (1), water taken under an access licence from this water source in the first 3 water accounting years of this Plan may not exceed a volume consisting of:
  - (a) 3 times the share component of the access licence,
  - (b) plus any water allocations assigned from another licence by a water allocation assignment under section 71T of the Act in those years,
  - (c) plus any water allocations recredited in accordance with section 76 of the Act in those years, and
  - (d) minus any water allocations assigned to another licence, by a water allocation assignment under section 71T of the Act in those years.

# **Division 3 Sharing flows on a daily basis**

# 45 Sharing flows on a daily basis

This Division is made in accordance with sections 20 (2) (b) and 21 (a) of the Act.

# 46 Total daily extraction limits

- (1) This Plan establishes a total daily extraction limit (hereafter **TDEL**) for each flow class as follows:
  - (a) very low flow access as provided for in clause 63 for year 1 to year 5 of this Plan, and 0 ML/day in the very low flows for years 6 to 10 of this Plan,
  - (b) 18.07 ML/day for A class,
  - (c) 58.07 ML/day for B class, and
  - (d) 60.07 ML/day for C class.

#### Note-

These flows represent 45% of the top of A class flows, 45% of the top of B class flows and in C class flows 30% of the  $30^{th}$  percentile flows in December.

(2) The TDEL for each flow class specified in subclause (1) applies to all rivers within this water source apart from those rivers identified as minor streams in a harvestable rights Order made under section 54 of the Act.

#### Note-

The harvestable rights Order applying to this area at the commencement of this Plan is that gazetted on 23 March 2001 under section 54 of the Act. It identifies minor streams as non-permanent 1st and 2nd order streams as shown on topographic maps.

# 47 Initial assignment of the TDEL to categories of access licence

The TDEL for each flow class will initially be assigned to categories of access licences according to the following:

- (a) Local water utility access licences:
  - (i) 0 ML/day of A class,
  - (ii) 0 ML/day of B class, and
  - (iii) 0 ML/day of C class.
- (b) Domestic and stock access licences:
  - (i) 0.07 ML/day of A class,

- (ii) 0.07 ML/day of B class, and
- (iii) 0.07 ML/day of C class.
- (c) Unregulated river access licences:
  - (i) 18 ML/day of A class,
  - (ii) 58 ML/day of B class, and
  - (iii) 60 ML/day of C class.

# 48 Unassigned TDEL

At the commencement of this Plan, there is no unassigned TDEL.

# Note—

Unassigned TDEL may vary as a result of the surrender, cancellation or non-renewal of an access licence's IDELs, or the operation of Part 8 of this Plan.

# **49** Daily extraction limits for individual access licence holders

- (1) Each access licence requiring an IDEL, as specified in Part 12 of this Plan, is assigned the same proportion of the TDEL specified in clause 47 as its share component bears to all the share components of licences of that category.
- (2) Notwithstanding subclause (1), in relation to those access licences that are currently excluded from a flow class or part of a flow class by existing conditions on the access licence or the water supply work nominated by the access licence, the IDEL resulting from subclause (1) will be adjusted to reflect as far as possible such an exclusion.

# 50 Granting of unassigned TDEL

- (1) Any unassigned TDEL may be assigned to access licences in the following circumstances:
  - (a) where they are granted as part of a new access licence,
  - (b) to a local water utility access licence where the Minister varies the access licence in accordance with sections 66 (3) or 66 (4) of the Act, or
  - (c) to existing access licences for the purpose of pumping into farm dams if:
    - (i) the purpose of the additional IDEL sought is established by the proponent,
    - (ii) the IDEL sought is the minimum required to satisfy that purpose, and
    - (iii) the extraction is consistent with the objectives and principles of this Plan.
- (2) Where additional IDELs are assigned to an access licence in accordance with this clause, the amount of IDEL so assigned shall be determined by the Minister consistent

with the ratios of share component to IDEL for the specific category of access licence as initially assigned under clause 49, as amended by clause 51.

# 51 Adjustment to TDELs and IDELs

- (1) Where IDELs are assigned under clause 50, any unassigned TDEL is reduced accordingly, and the TDEL assigned to the appropriate licence category in clause 47 is increased accordingly.
- (2) Pursuant to section 45 (1) (b) of the Act, if total extraction of water under domestic and stock or native title rights exceeds the level specified in Part 5 of this Plan:
  - (a) first the unassigned TDEL specified in clause 48 then, if necessary, the TDEL for unregulated river access licences in clause 47 (c) shall be diminished to allow these additional basic landholder rights to be met, and
  - (b) the IDELs of each unregulated river access licence shall then be reduced to comply with this diminished TDEL.
- (3) Pursuant to section 45 (1) (b) of the Act, if any unassigned TDEL cannot meet either:
  - (a) the IDEL requirements of applicants for new access licences for local water utilities, domestic and stock access, unregulated river (Aboriginal cultural) access, unregulated river (Aboriginal commercial) access, and unregulated river (research) access, or
  - (b) a local water utility's IDEL requirements resulting from a variation by the Minister under sections 66 (3) or 66 (4) of the Act,

then the TDEL for unregulated river access licences in clause 47 (c) will be diminished to such an extent as to allow those requirements to be met.

- (4) Following an adjustment to the TDEL for unregulated river access licences in subclause (3) the IDELs of each unregulated river access licence will then be reduced to comply with this diminished TDEL.
- (5) Any adjustment to unregulated river access licence IDELs arising from this clause will be done at intervals of no greater than 5 years.
- (6) If A or B class daily extraction limits are surrendered in accordance with clause 32 (3) (c), the TDEL for unregulated river access licences in clause 46 (1) (b) and (c) and clause 47 (c) (i) and (ii) will be reduced to reflect this change, and the planned environmental water in clause 21 (1) (b) and (c) increased by a corresponding amount.
- (7) If water that, pursuant to an access licence:
  - (a) is committed to adaptive environmental water, then the TDEL for classes specified

on the committed access licence in the specified category will be reduced by the IDEL on the access licence so committed and clauses 46 and 47 adjusted accordingly, or

(b) is uncommitted to adaptive environmental water, then the TDEL for classes specified on the committed access licence in the specified category will be increased by the IDEL on the access licence so uncommitted and clauses 46 and 47 adjusted accordingly.

# 52 Administrative arrangements for managing access to daily flows

- (1) Notwithstanding the forgoing provisions of this Division, this Plan allows group management of access licences with respect to the IDELs.
- (2) The Minister may determine that, from the commencement of this Plan and until otherwise determined:
  - (a) all access licences with IDELs shall be made part of a group maintained by the Minister, and
  - (b) access licences with IDELs will be assessed as a whole against their combined IDELs.
- (3) At any time when subclause (2) does not apply:
  - (a) access licence holders may make a request to form a group for their access licences,
  - (b) access licence holders may have their access licence removed from a group, in which case they shall be permitted to extract under that licence a maximum of the licensed IDEL, and
  - (c) where an access licence is removed or added to a group, the group combined IDEL shall be adjusted by the amount of IDEL on the subject licence.
- (4) Groups will be managed according to the following rules:
  - (a) daily extraction by a group cannot exceed the combined IDELs of all access licences in the group,
  - (b) where it been assessed that a holder of an access licence within a group is repeatedly causing the combined IDEL to be exceeded then the Minister may remove that access licence from the group,
  - (c) where daily extraction by a group exceeds the combined IDELs of all access licences in the group, then the Minister may dissolve the group and require each access licence holder to comply with the licensed IDELs,
  - (d) should a holder of an access licence which is part of a group commit the IDELs of

that licence to the environment consistent with section 8 (1) (c) of the Act, then those IDELs shall be removed from the group,

- (e) an access licence may not be in more than one group, and
- (f) the Minister may refuse to allow an access licence to be included in a group, and may refuse a request to form a group.

# 53 Infrastructure failure

In the event of infrastructure failure, the Minister can elect to:

- (a) continue to announce the current flow class,
- (b) announce another flow class based on climatic conditions and any other flow gauging information, or
- (c) restrict access to water to the lowest flow class.

# Note-

Infrastructure is defined in the dictionary.

# Note—

If satisfied that it is necessary to do so in the public interest, the Minister may direct the holders of an access licence to cease using a water supply work in accordance with section 323 of the Act.

# Part 11 Access licence dealing rules

# 54 Access licence dealing rules

- This Part is made in accordance with section 20 (1) (d) of the Act and with the Minister's access licence dealing principles gazetted on 27 December 2002 under section 71Z of the Act.
- (2) Applications for access licence dealings may be granted subject to the Minister's access licence dealing principles gazetted from time to time under section 71Z of the Act and the rules in this Part.

# Note—

There are a number of mechanisms within the Act, called access licence dealings, to change either the ownership of all or part of an access licence, or the location within a water source at which all or part of the share and extraction components of access licences can be exercised. These dealings are governed by the principles in section 5 of the Act, the Minister's access licence dealing principles, and the rules in this Part.

#### Note—

Where there is an inconsistency between access licence dealing rules established in this Plan and Minister's access licence dealing principles gazetted subsequent to the commencement of this Plan, section 71Z of the Act provides for the access licence dealing rules in this Plan to prevail.

# 55 Rules relating to constraints within this water source

- (1) This clause applies to any relevant dealings under sections 71D, 71F and 71J of the Act, and with respect to water allocation assignments within this water source under section 71T of the Act.
- (2) Dealings are prohibited under this clause if:
  - (a) any of the access licences or water allocations involved are not within this water source, unless the dealing is permitted under clause 60, or

#### Note-

Clause 57 relates to any dealings that involve an access licence moving from one water source to another.

(b) the dealing would result in an access licence extraction component that had nominated a work outside of the Upper Coopers Creek Area, nominating a work within the Upper Coopers Creek Area, shown on the map in Schedule 2.

# 56 Rules for access licence dealings which alter the times, rates or circumstances specified in access licence extraction components

Notwithstanding clause 55, applications under section 71S of the Act to vary the times, rates or circumstances specified in an access licence with respect to the taking of water under the licence are prohibited, unless the dealing is in accordance with clause 50.

# 57 Rules for change of water source

(1) This clause relates to dealings under section 71R of the Act.

# Note-

Section 71R dealings are the mechanism by which access licences can move from one water source to another. Once the change in water source has been affected, if permitted, the new licence will have to nominate specified works (by a dealing under section 71W of the Act) in the receiving water source before extraction can commence.

- (2) Dealings under section 71R of the Act are prohibited in this water source, unless provided for in this clause.
- (3) An access licence with a share component specifying this water source may be cancelled and a new licence issued in another water source only if the new access licence issued is within this Unit, and the access licence dealing rules in the other water source permit such a dealing.
- (4) An access licence with a share component specifying another water source may be cancelled and a new licence issued in this water source only if the access licence dealing rules in the other water source permit such a dealing, and
  - (a) the access licence cancelled is within this Unit, and

- (b) the total access licence share components in this water source do not increase above those existing at the commencement of this Plan.
- (5) The volume of share component on an access licence issued under this clause is to be the volume of the cancelled access licence share component.
- (6) The extraction component of the cancelled access licence is not to be carried over to the new access licence.

# 58 Rules for conversion of access licence category

- (1) This clause relates to dealings under section 710 of the Act.
- (2) Conversion of an access licence of one category to an access licence of another category may be permitted only if:
  - (a) the conversion is from an unregulated river access licence to a runoff harvesting access licence, or
  - (b) the conversion is from a runoff harvesting access licence to an unregulated river access licence.
- (3) The volume of share component on an access licence issued under this clause is to be the volume of the cancelled access licence share component.

# 59 Rules for interstate access licence transfer

- (1) This clause relates to dealings under section 71U of the Act.
- (2) Dealings that result in the interstate transfer of an access licence into or out of this water source are prohibited.

# 60 Rules for water allocation assignments between water sources

- (1) This clause relates to dealings under section 71T of the Act, in relation to water allocation assignments between water sources.
- (2) Dealings under section 71T of the Act that result in water allocation assignments to or from access licences in this water source are prohibited unless provided for in this clause.
- (3) Dealings that assign water allocations between access licences inside this water source and access licences outside this water source, but inside this Unit, are permitted only if the access licence dealing rules in the other water source permit such a dealing.
- (4) Dealings that assign water allocations between access licences inside this water source, are permitted, subject to clause 55.

#### Note-

Each water allocation assignment must be applied for. Licence holders may enter into private contracts to assign water allocations for a number of years. Such contracts are not guaranteed by the Government, and approval must be sought annually. Approval will be subject to the rules in this Plan, including local impact assessment.

# 61 Rules for interstate assignment of water allocations

- (1) This clause relates to dealings under section 71V of the Act.
- (2) Dealings that result in interstate assignment of water allocations to or from this water source are prohibited.

# **Part 12 Mandatory conditions**

# 62 Mandatory conditions on access licences

- (1) This Part is made in accordance with sections 17 (c) and 20 (2) (e) of the Act.
- (2) All access licences shall have mandatory conditions in relation to the following:
  - (a) the specification of the share component of the access licence,
  - (b) the specification of the extraction component of the access licence, including IDELs arising from the operation of Part 10 Division 3 of this Plan where applicable, and the variation thereof,
  - (c) the requirement that extraction under the access licence will be subject to the available water determinations,
  - (d) the requirement that extraction under the access licence will be subject to the water allocation account management rules established in Part 10 Division 2 of this Plan,
  - (e) the requirement that the taking of water in accordance with the access licence will only be permitted if the resulting debit from the access licence water allocation account will not exceed the volume of water allocation remaining in the account,
  - (f) the requirement that water may only be taken under the access licence by the water supply work nominated by the access licence, and
  - (g) any other conditions required to implement the provisions of this Plan.

# 63 Very low flow access conditions

(1) Notwithstanding any cease to pump conditions established on the licence, during periods of very low flows, holders of access licences listed on Schedule 4 may continue to access water to comply with the requirements of the Food Production (Safety) Act or the Prevention of Cruelty to Animals Act for the following purposes:

- (a) fruit washing,
- (b) cleaning of dairy plant and equipment for the purpose of hygiene,
- (c) poultry watering and misting, and
- (d) cleaning of enclosures used for intensive animal production for the purposes of hygiene.
- (2) The maximum daily volume that can extracted under subclause (1) will be the minimum required to satisfy the purposes in that subclause, will be individually assessed and specified on each access licence within 12 months of the commencement of this Plan, will not exceed 20 kilolitres per day, and will not be increased.
- (3) Upon written request by the holder of an access licence, the Minister may add a licence to Schedule 4, but only if the licence meets the purpose requirements established in subclause (1), and the purpose existed prior to 1 July 2004.
- (4) A licence will be removed from the Schedule if:
  - (a) any access licence dealing results in the water being extracted from a different location,
  - (b) an alternative water supply is obtained, that satisfies the requirements of subclause (1), or
  - (c) the licence is surrendered, cancelled, or not renewed.
- (5) Notwithstanding subclauses (1) to (4), extraction of water by an approved water supply work is only permitted if there is visible flow in the river in the vicinity of the work.
- (6) An assessment of the continuing requirements for access under this clause will be undertaken before the end of the Plan, and the schedule amended or deleted at the end of the Plan, if such a review determines that this concessional access is no longer required.
- (7) The assessment made under subclause (6) will be undertaken for the Plan as a whole, and for each individual licence on the Schedule.

# 64 Unregulated river access licences

All unregulated river access licences shall have mandatory conditions to give effect to the following:

(a) water may only be taken in accordance with a flow class determined by the Minister, at a rate not exceeding that specified for the flow class on the access licence extraction component, unless otherwise authorised by a registered group, and (b) notwithstanding subclause (a), water may be taken without any restrictions in rate from an in-river dam while the dam is passing all inflows.

# 65 Local water utility access licences

All local water utility access licences shall have mandatory conditions to give effect to the following:

- (a) water may only be taken for the purposes of supplying water for the exercise of a water supply function of the local water utility or for other such purpose provided for under the Act,
- (b) water may only be taken in accordance with a flow class determined by the Minister, at a rate not exceeding that specified for the flow class on the access licence extraction component, and
- (c) notwithstanding subclause (b), water may be taken without any restrictions in rate from an in-river dam while the dam is passing all inflows.

# 66 Domestic and stock access licences

All domestic and stock access licences shall have mandatory conditions to give effect to the following:

- (a) water may only be taken for the purposes of domestic consumption or stock watering as defined in section 52 of the Act,
- (b) water may only be taken in accordance with a flow class determined by the Minister, at a rate not exceeding that specified for the flow class on the access licence extraction component, unless otherwise authorised by a registered group,
- (c) notwithstanding subclause (b), water may be taken without any restrictions in rate from an in-river dam while the dam is passing all inflows, and
- (d) the conditions in subclauses (b) and (c) are not to be imposed if the extraction component of the access licence specifies that water may only be taken from a runoff harvesting dam.

# 67 Runoff harvesting access licences

All runoff harvesting access licences shall have a mandatory condition imposed on them specifying that water may be taken without restriction in rate, but only from the specified work.

# 68 Unregulated river (Aboriginal commercial) access licences

The following conditions shall be imposed on unregulated river (Aboriginal commercial) access licences:

- (a) water shall only be taken by, or on behalf of, Aboriginal communities or Aboriginal persons,
- (b) water may only be taken in accordance with a flow class determined by the Minister, at a rate not exceeding that specified for the flow class on the access licence extraction component, unless otherwise authorised by a registered group,
- (c) notwithstanding subclause (b), water may be taken without any restrictions in rate from an in-river dam while the dam is passing all inflows, and
- (d) the conditions in subclauses (b) and (c) are not to be imposed if the extraction component of the licence specifies that water may only be taken from a runoff harvesting dam.

# 69 Unregulated river (Aboriginal cultural) access licences

All unregulated river (Aboriginal cultural) access licences shall have mandatory conditions to give effect to the following:

- (a) water shall only be taken by Aboriginal persons or communities for personal, domestic and communal purposes including the purposes of drinking, food preparation, washing, manufacturing traditional artefacts, watering domestic gardens, cultural teaching, hunting, fishing, and gathering, and for recreational, cultural and ceremonial purposes,
- (b) water may only be taken in accordance with a flow class determined by the Minister, at a rate not exceeding that specified for the flow class on the access licence extraction component, unless otherwise authorised by a registered group,
- (c) notwithstanding subclause (b), water may be taken without any restrictions in rate from an in-river dam while the dam is passing all inflows, and
- (d) the conditions in subclauses (b) and (c) are not to be imposed if the extraction component of the access licence specifies that water may only be taken from a runoff harvesting dam.

# 70 Unregulated river (research) access licences

All unregulated river (research) access licences shall have mandatory conditions to give effect to the following:

- (a) water shall only be taken for the purpose of scientific research, experimentation or teaching by accredited tertiary institutions, government bodies or other approved organisations, where any primary production resulting from the research program is not sold for profit,
- (b) water may only be taken in accordance with a flow class determined by the Minister, at a rate not exceeding that specified for the flow class on the access licence

extraction component, unless otherwise authorised by a registered group,

- (c) notwithstanding subclause (b), water may be taken without any restrictions in rate from an in-river dam while the dam is passing all inflows, and
- (d) the conditions in subclauses (b) and (c) are not to be imposed if the extraction component of the access licence specifies that water may only be taken from a runoff harvesting dam.

# 71 Mandatory conditions on water supply works approvals

All approvals for water supply works in this water source shall have mandatory conditions in relation to the following:

- (a) flow measurement devices:
  - (i) shall be installed and maintained on all works used for extraction of water under an access licence, and
  - (ii) shall be of a type and shall be maintained in a manner which is acceptable to the Minister,
- (b) water extraction and property water management infrastructure details shall be provided to the Minister on request,
- (c) it is the responsibility of the work approval holder to ascertain from the Minister the flow class at any time before commencing to take water under an access licence with an IDEL,
- (d) notwithstanding all other rights and conditions, extraction of water from a river by an approved water supply work is not permitted if there is no visible flow in the river in the vicinity of the work,
- (e) extraction under an access licence through an approved work is only authorised with respect to the work nominated by the access licence,
- (f) a 100 metre buffer will be applied between any endangered ecological community and the location of any new water supply work, if required to protect the endangered ecological community, and
- (g) appropriate buffers will be applied between any Aboriginal sites of spiritual, cultural or social values as identified by the Bundjalung Elders and the relevant Aboriginal Land Council, and the location of any new water supply work, if required to protect the Aboriginal sites of spiritual, cultural or social values.

# Part 13 Granting and amending water supply works approvals

# 72 Granting and amending water supply works approvals

This Part is made in accordance with section 21 (b) of the Act.

# 73 Runoff harvesting dams

- (1) New or expanded runoff harvesting dams shall, in addition to other considerations, be subject to the dam capacity not exceeding that which is consistent with the access licence share component specifying the runoff harvesting dam as the nominated work.
- (2) When the water allocations that may be taken from a runoff harvesting dam are reduced either by the Minister, or on application of the approval holder, or by an assignment in accordance with Part 11 of this Plan, the Minister may impose an additional condition requiring the dam to be modified so as to reduce its capacity, or requiring the water taken and evaporated from the dam to be reduced, consistent with the reduction in water allocations available.

#### Note-

Extraction of water from a runoff harvesting dam requires a runoff harvesting access licence, unless the runoff harvesting dam is within the maximum harvestable right dam capacity for the property on which it is located, in which case no licences or approvals are required. Runoff harvesting is a category of access licence to be established by regulation under section 57 (k) of the Act.

# 74 In-river dams

No new in-river dams shall be approved within this water source.

#### Note-

Taking of water from an in-river dam requires an access licence unless it is taken in accordance with section 52 of the Act (domestic and stock rights). In either case, however, the dam requires a water management works approval unless exempted by regulation under the Act.

# Part 14 Monitoring and reporting

# 75 Monitoring and reporting of performance indicators

The monitoring of the performance indicators specified in clause 12 of this Plan shall be undertaken by the Minister.

#### Note-

# Review and Audit of this Plan

In accordance with section 43A of the Act, the Natural Resources Commission must undertake a review of this Plan prior to any decision to extend its term or to make a new plan. The review must consider the extent to which the Plan's water sharing provisions have contributed to achieving or not achieving the relevant natural resource management standards and targets in the catchment management area (as referred to in section 5 of the *Catchment Management Authorities Act 2003*).

When undertaking this review the Natural Resources Commission is required to call for public submissions. The

Commission will take into consideration any submission received as well as any other relevant State-wide or regional government policies or agreements that apply to the catchment management area.

In accordance with section 44 of the Act, this Plan will be audited at intervals of no more than five years, for the purpose of ascertaining whether its provisions are being given effect to. This audit is to be carried out by an audit panel appointed by the Minister in consultation with the water management committee, where one exists.

#### Note-

Implementation Program

In accordance with section 51 of the Act, the Minister may establish an Implementation Program that sets out the means by which the provisions of this Plan are to be achieved.

It is proposed that the Minister establish an Implementation Program for this Plan. Pursuant to section 51 (5) of the Act, the Implementation Program is to be reviewed annually by the Minister to determine whether it is effective in implementing this Plan.

The results of the review of the Implementation Program are included in the annual report for the Department.

# Part 15 Amendment of this Plan

# 76 Amendment of this Plan

This Part is made in accordance with section 45 (1) (b) of the Act.

#### 77 Assessment of fish passage requirements

- The Minister may, under section 45 (1) (b) of the Act, and by notice published in the NSW Government Gazette, vary the very low flow level established in clause 17 (a) (iv) and consequently the bottom of A class established in clause 17 (b) (iv), following an assessment of fish passage flow requirements.
- (2) Any variation made under subclause (1) may result in the very low flow level at clause 17 (a) (iv) being varied to any level within the range of 20 ML/day and 31 ML/day.
- (3) The Minister should cause the fish passage assessment in subclause (1) to be undertaken as part of the review of this Plan under section 43 (2) of the Act.
- (4) The fish passage assessment should assess whether the provisions in this Plan regarding fish passage flow requirements for the Eastern Freshwater Cod (*Maccullochella ikei*) have changed as a result of the removal or modification of artificial barriers in this water source, or a changed scientific understanding of the flow requirements.
- (5) In undertaking the assessment the Minister should:
  - (a) consult with the NSW Environment Protection Authority, NSW Fisheries, NSW Agriculture, and the NSW National Parks and Wildlife Service, and
  - (b) Prepare a report indicating:

- (i) the results and conclusions in terms of the degree to which the fish passage flow requirements have been met,
- (ii) the flow levels recommended to meet the fish passage flow requirements, and
- (iii) the socio-economic impacts of any recommended changes to the flow levels.

#### 78 Review of fish passage assessment

- The Minister should seek advice from a review body on the report specified in clause 77 (5) (b) before varying this Plan in accordance with clause 77 (1), if the field verification recommends a variation in the very low flow levels established in clause 17.
- (2) This review body may be:
  - (a) a water management committee with water sharing responsibilities for this water source,
  - (b) the relevant Catchment Management Authority, or
  - (c) an expert advisory panel or advisory committee established for this purpose by the Minister on the recommendation of a water management committee or Catchment Management Authority referenced at subclause (2) (a).
- (3) The review body should provide advice to the Minister on the fish passage assessment report, and advise on any changes to the recommendations contained in the report in relation to any variation of the very low flow levels.
- (4) The review body should respond to the Minister as soon as practical after receiving the report, or within 3 months of that date at the latest.

#### 79 Other amendment of this Plan

This Plan can be amended in accordance with clause 51 in respect to adjustments to TDELs and IDELs.

#### Dictionary

The following definitions apply to this Plan in addition to the definitions set out in the Act:

*account water* is the balance in an access licence water allocation account at a particular time. Note—

An access licence water allocation account records water allocations accrued under the licence as well as water allocations taken, assigned or re-credited. The operation of the account is also governed by rules for the carrying over of credits from one accounting period to the next and rules for the maximum credit that may be allowed to accumulate in the account as established in a water sharing plan. Water allocations are the shares of available water accrued under an access licence from time to time as a result of available water determinations.

conversion factor refers to the adjustment factor that is to be applied to an access licence share

Water Sharing Plan for the Coopers Creek Water Source 2003 [NSW]

component when it is cancelled in one water source, and reissued in a different water source and visa versa, or when the access licence is converted from one category to another. It is designed to provide for the fact that the value of a unit of share component in terms of the average water allocations that result from it may vary from one water source to another, or from one category to another.

**endangered ecological communities** means ecological communities listed in Schedule 1 of the *Threatened Species Conservation Act 1995* or Schedule 4 of the *Fisheries Management Act 1994*.

*extraction limit* is a limit on the amount of water that may be extracted from an extraction management unit.

*extraction management unit* is a group of water sources for the purpose of managing annual average extraction.

*farm dam* is a privately owned dam typically of earthen construction designed to collect and/or store water for use on one or a few properties. It does not include publicly owned dams or weirs. See also *in-river dam* and *runoff harvesting dam*.

**flow classes** are categorised by the size and duration of flow levels in unregulated rivers, for example:

- (a) very low flows may be a class on their own,
- (b) low flows may be categorised as 'A' class,
- (c) moderate flows may be categorised as 'B' class,
- (d) high flows may be categorised as 'C' class,
- (e) very high flows may be categorised as 'D' class, and
- (f) extremely high flows may be categorised as 'E' class.

*flow gauging station* is a device that is used to measure the height of a river, from which the flow in the river can be calculated.

*individual daily extraction limit (IDEL)* is the volume of water that may be extracted by an individual access licence from an unregulated river on a daily basis from a particular flow class.

infrastructure includes, but is not limited to, a:

- (a) flow gauging device or any other appliance that is used to measure the height of a river relative to a known datum point, from which the flow in the river can be calculated, or
- (b) flow announcement system which is the mechanism by which the Minister communicates daily flow classes to the holders of an access licence within this water source.

*in-river dam* is a dam on a 3rd, 4th or higher order river. 3rd, 4th or higher order rivers are as defined in the Order made under section 5 of the *Water Act 1912* in relation to the definition of a "river" gazetted 23 March 2001. See also *farm dam* and *runoff harvesting dam*.

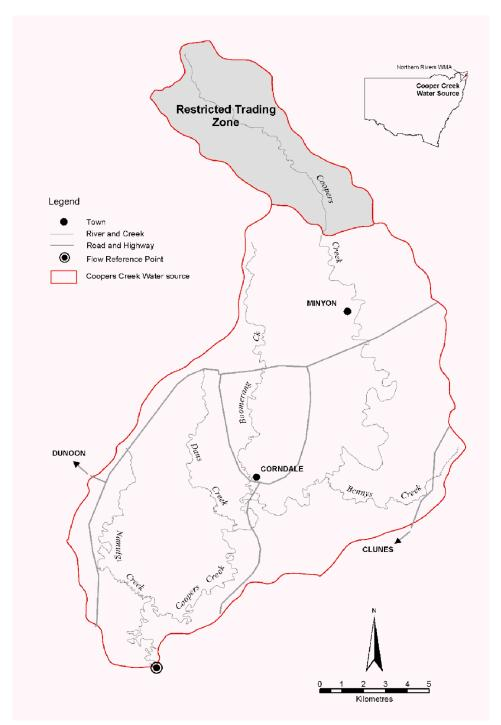
**stock watering** means the watering of stock being raised on the land, but does not include the use of water in connection with intensive animal husbandry.

**runoff harvesting dam** is a farm dam on a hillside or 1st or 2nd order stream which collects and stores rainfall runoff. 1st and 2nd order streams are as defined in the Order made under section 5 of the *Water Act 1912* in relation to the definition of a river gazetted 23 March 2001. See also **farm dam** and **in-river dam**.

#### Note—

This Order refers to watercourses shown as blue lines on topographic maps. The lines which are uppermost in a catchment are 1st order streams, when two 1st order streams are joined they make a 2nd order stream, etc. For more information see the Farm Dams Assessment Guide available from the Department of Land and Water Conservation.

**total daily extraction limit (TDEL)** is the volume of water that may be extracted under access licences from an unregulated river on a daily basis from a particular flow class.



### Schedule 2 Coopers Creek Water Source

### Schedule 3 Rivers in the Coopers Creek Water Source

This water source includes, without limitation:

Bennys Creek

Boomerang Creek

Byrangery Creek
Coopers Creek
Dans Creek
Little Bennys Creek
Numalgi Creek
Repentance Creek
Turkey Creek
Yankey Creek

### Schedule 4 Access licences with very low flow access

Access licence number	Purpose
30SL037403	Dairy washdown
30SL039160	Dairy washdown
30SL039693	Piggery hosedown
30SL040380	Dairy washdown
30SL066147	Chicken cooling
30SL066308	Dairy washdown
30SL066309	Dairy washdown

#### Note-

The access licence details in this Schedule may change during the period of this Plan. The offices of the Department of Land and Water Conservation, shown in Appendix 2, should be contacted for a current list.

### Schedule 5 Contribution to relevant targets in the December 2002 State Water Management Outcomes Plan

#### Levels of assessed contribution:

FULL—contributes to target in full

HIGH—while not fully contributing to target is considered a good level of contribution

PARTIAL—goes some way to contributing to the target

LOW—only small degree of contribution to the target

Relevant Target

Level of contribution Target 1c Long term average annual<br/>extraction limits which are ecologically<br/>sustainable, and which minimiseHIGH<br/>HIGH<br/>downstream impacts, established in all<br/>coastal water sources

Target 1f Rules for adjustments to future<br/>available water determinations in the event<br/>that the extraction limits are exceeded,<br/>clearly prescribed in consultation with the<br/>relevant management committee, and<br/>acted uponFULL

Target 2 All management plansincorporating mechanisms to protect andrestore aquatic habitats, and the diversityand abundance of native animals andplants, with particular reference tothreatened species, populations andcommunities and key threateningprocesses

Target 4a Wherever the frequency of "endof system" daily flows would be less than60% of the pre-development level withoutenvironmental water rules or extractionFULLlimits, the flows increased to 60% of pre-development levels or increased by at least10% of the pre-development frequency

- Part 9 of this Plan sets out the basis for the extraction limit of the Richmond Extraction Management Unit.
- Until the cumulative impact of this limit can be assessed for all of this Unit it is difficult to assess ecological sustainability and downstream impacts.
- Rules set out in Part 9 of this Plan.
- This Plan has put in place TDELs that will improve very low to moderate flows and protect 70 % of high flows.
- This water source has been assessed as high conservation value and the improvement in flows should help to preserve these values although the flow protection will remain below 50% of natural for low to moderate flows.
- The Eastern Freshwater Cod and the Oxylean Pygmy Perch are threatened species occurring in this water source. The TDELs in this Plan should assist the recovery of these species, particularly the Eastern Freshwater Cod, and an assessment and amendment clause has been included to review the fish passage requirements.
- In A Class, 50% of flow is protected which is more than a 10% improvement on estimated pre-plan, and substantially reduces full development impact.
- In B Class, 50% of flow is protected which is more than a 10% improvement on estimated pre-plan and substantially reduces full development impact.
- In C Class, 70% of flow is protected.

Target 4b Frequency of "end of system"daily very low flows (as defined by localfield investigation) protected or restored topre-development levels to maintain orrestore their critical ecological functions,FULLdrought refuges and habitat connectivity. Inthe absence of such local assessments,protection extended up to at least the pre-development 95<sup>th</sup> percentile

Target 5 Access rights for water accesslicensees clearly and legally specified interms of share and extraction components

Target 6b For surface water sources, a<br/>pathway for reducing the share<br/>components to 200 percent of the long<br/>term average annual extraction limit to be<br/>established not later than the end of the<br/>term of the SWMOPFULL

Target 7 Mechanisms in place to enableAboriginal communities to gain an<br/>increased share of the benefits of the waterHIGH<br/>economy

Target 8 Daily extraction componentsspecified and tradeable, subject tometering, reporting and compliance, for atleast 50 percent of unregulated riveraccess licences and for 80 percent ofstressed unregulated rivers

Target 12 Measures in place in all watersources subject to a gazetted watersharing plan to protect domestic and stockrights from the impact of other wateraccess and use

- Cease to pump (CTP) levels for all months except July, August and September protect flows below 14 ML/day in years 1 to 5 and 17 ML/day in years 6 to 10 of this Plan, which is below the 95<sup>th</sup> percentile for all days.
- CTP levels for July, August and September protects flows below 20 ML/day in years 1 to 5 and 31 ML/day in years 6 to 10 of this Plan which is below the 95<sup>th</sup> percentile for all days.
- Field verification established high connectivity along the main trunk of Coopers Creek at 17 ML/day.
- This Plan clarifies the access licence share component and IDELs for distribution to individual licences, and provides principles for dealing with them.
- Total licensed share components for the Richmond River Extraction Management Unit should not exceed 200% of extraction limit for this Unit.
- The Government has established alternative mechanisms to address this target.
- This Plan also provides market opportunities.
- This Plan provides an exemption from embargo for Aboriginal cultural purposes.
- No unallocated water available.
- This Plan establishes TDELs across the whole water source.
- Cease to pump level will protect flows for domestic and stock rights.

Target 13 The knowledge sharing, trainingand resources necessary to ensure thatAboriginal people have the capacity to beHIGHeffectively involved in water managementidentified and addressed

Target 14 Water sources, ecosystems and<br/>sites of cultural or traditional importance toAboriginal people identified, plans of<br/>management prepared, and measures put<br/>in place to protect and improve themFULL

Target 16a All share components of<br/>access licences tradeableFULL

**Target 16c** Conversion factors and protocols established to facilitate trading and dealings between water sources, whilst FULL also protecting existing access and environmental water

Target 16d Reduced conversion factorsonly applied when necessary to offsetincreased losses associated with watersupply delivery

Target 16eAny unassigned access rightsidentified and clear mechanismsN/Aestablished for their future assignment

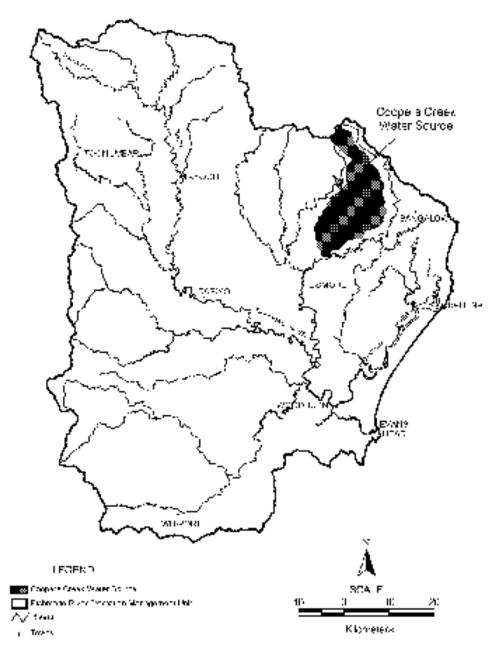
Target 16f Zones established wherenecessary for environmental protectionand limits/constraints on water dealings inthem made explicit

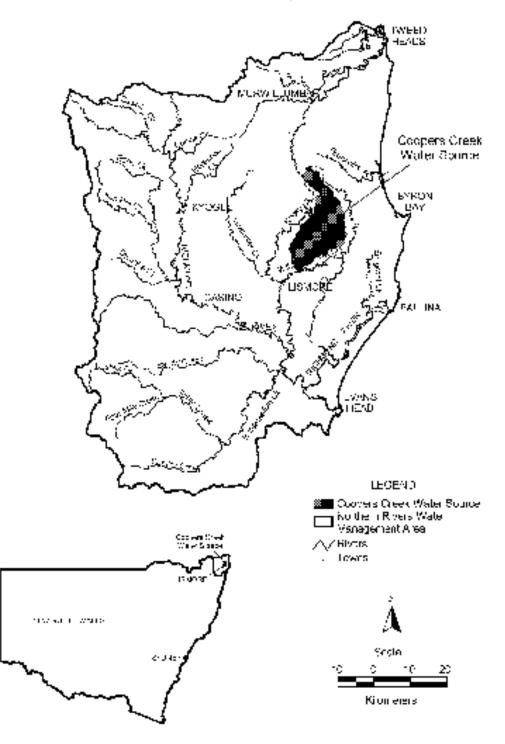
- Aboriginal community representatives have been actively involved in development of this Plan and their advice has been incorporated into this Plan.
- Two Aboriginal community representatives were on the committee that prepared this Plan.
- Meetings were held with the Bundjalung Elders, Ngulinghah and Fart North Coast Aboriginal Land Councils, and an Aboriginal Steering Committee for water sharing plans has been established.
- Part 11 of this Plan provides for trading of access licence share components and IDELs.
- This Plan establishes an exchange rate of 1:1 for trading between water sources in the Richmond Extraction Management Unit.
- This Plan does not impose reduction factors.
- This Plan has no unallocated water.
- This Plan establishes a trading zone for the Upper Coopers Creek Area.
- The Upper Coopers Creek Area is important for seeding biodiversity through the Coopers Creek system and there are many significant and sacred sites for the Aboriginal people of the area, and facilitating reducing access licences in the Upper Coopers Creek Area would further these values.

Target 35 All management plansincorporating water quality objectives thathave considered Government approvedInterim Environmental Objectives, thecurrent Australian and New ZealandEnvironment and Conservation CouncilGuidelines and the recommendations ofrelevant Healthy Rivers CommissionInquiries

- This Plan includes a generalised water quality objective.
- This Plan does provide reasonably high level of environmental protection which should assist in protecting water quality.

### Schedule 6 Richmond River Extraction Management Unit





### **Appendix 1 Northern Rivers Water Management Area**

#### **Appendix 2 Location of maps**

The maps in relation to this Plan may be inspected at:

District Office Department of Land and Water Conservation Suite 6, Alstonville Plaza ALSTONVILLE NSW 2477

Regional Office Department of Land and Water Conservation 76 Victoria Street GRAFTON NSW 2460

## **Appendix 3 Performance indicators**

#### Performance indicators for the Coopers Creek Water Sharing Plan

Performance indicator	Related objective	As measured by	Commentary
			<ul> <li>River Flow Objectives (RFOs) 1, 2 and 6.</li> <li>RFOs are the objectives agreed to by the NSW Government aimed at safeguarding river flows for environmental health.</li> <li>Note–</li> </ul>
			Not every objective is relevant to every river in NSW.
			<ul> <li>Plan will contribute to a decrease in the frequency and duration of low flows.</li> </ul>
(a) hange in low flows.	11 (a) 11 (d) 11 (e) 11 (f) 11 (g)	<ul> <li>Assessment of change in flow duration characteristics, from time of Plan commencement, at identified reference points.</li> </ul>	<ul> <li>This assessment will focus on the plan's end of system reference point(s), and will be based on a qualitative assessment of compliance with the water sharing rules, due to the current modelling limitations in most unregulated rivers.</li> </ul>
			<ul> <li>Where data is limited, it is only possible to assess change from the period of plan commencement to the time the indicator is assessed.</li> </ul>
			<ul> <li>There will be a high climatic influence on changes to the flow characteristics, depending on if the time period of assessment has been wet or dry.</li> </ul>

• RFO 3.

· Assessment of change in flow

duration characteristics,

identified reference points.

from time of Plan

commencement, at

- Plan will maintain or increase the frequency and duration of moderate to high flows.
- This assessment will focus on plan's end of system reference point(s), and will be based on a qualitative assessment of compliance with the water sharing rules, due to the current modelling limitations in most unregulated rivers.
- Where data is limited, it is only possible to assess change from the period of plan commencement to the time the indicator is assessed.
- There will be a high climatic influence on changes to the flow characteristics, depending on if the time period of assessment has been wet or dry.

(b) Change in 11 (a) moderate to 11 (e) high flows. 11 (f) 11 (g)

Historical version for 1 July 2004 to 9 December 2004 (accessed 23 November 2024 at 13:54)

					water source and dependent ecosystems.
				•	The focus of this performance indicator will be the effect of flow strategies.
	Change in ecological		<ul> <li>Periodic assessment of identified attributes of this water source and dependent ecosystems.</li> </ul>	•	Information on flow requirements of ecological systems is limited so physical or hydraulic surrogates will be used to assess the influence of the Plan. For example, the status of wetted area, depth in pools and flow velocity over riffles.
	condition of this water source and dependent ecosystems.	11 (f) 11 (b) 11 (g)			In addition to the environmental water provisions defined in this Plan, there are many other factors that contribute to achievement of ecological objectives. Riparian vegetation, water quality, farming techniques, soil erosion, water flow patterns and other catchment characteristics all significantly influence ecological condition. It is difficult to assess which factor is the most influential at a particular time and place.
			•	Research and development into the impacts of flow on ecological condition will be incorporated into assessment of the plan where the information is available and relevant.	
(d)	Extent to which basic landholder rights requirements have been met.	11 (a)	Assessment of cease to pump levels in relation to basic rights requirements.	•	Basic landholder rights usage figures in water sharing plans are estimated (not actual use).

• The ecological influence of the Plan is limited to providing for changes in flow regime aimed at improving the ecological condition of the

		economic status of a region, for example commodity prices.
11 (e) 11 (f) 11 (g)	provided over the time of the plan. Number of new off stream storages. Change in unit price of water transferred.	<ul> <li>Measurement of the number of new off stream storages will indicate the adjustment to the rules and the ongoing access to water.</li> <li>Assessment undertaken as part of plan performance monitoring will make assumptions to attempt to identify the impact of the plan provisions.</li> <li>The data can reflect changes in crops, commodity prices, climate, water availability, economic climate and input costs.</li> </ul>
• 11 (b)	Assessment of amount and type of information collected to identify the range of values of water to Aboriginal people.	• The collection of information on the values associated with water is considered the first step in addressing the objects of the Act. It would be expected that at the end of five years there should be relevant information collected for each water source, as a minimum requirement.
• 11 (b)	type of information collected to identify the range of values of water to Aboriginal people. The number referrals to Local Aboriginal Land Councils and Bundjalung Elders.	<ul> <li>The collection of information on the values associated with water is considered the first step in addressing the objects of the Act. It would be expected that at the end of five years there should be relevant information collected for each water source, as a minimum requirement.</li> <li>Consultation with the local Aboriginal community will seek to minimise effects on important social, customary, cultural, and spiritual values.</li> </ul>
	11 (e) 11 (f) 11 (g) 11 (b)	the plan.11 (e) 11 (f)• Number of new off stream storages.11 (g)• Change in unit price of water transferred. • Change in gross margins.11 (b)• Assessment of amount and type of information collected to identify the range of values of water to Aboriginal people.11 (b)• Assessment of amount and type of information collected to identify the range of values of water to Aboriginal people.11 (b)• Assessment of amount and type of information collected to identify the range of values of water to Aboriginal people.11 (b)• Assessment of amount and type of information collected to identify the range of values of water to Aboriginal people.11 (b)• Information on the number of water transfers and number of new licence applications

• There are many factors affecting economic status of a region, for

# Appendix 4 (Repealed)